Big Hollow Ranch Apache County, Arizona



Photo [6] – Deeded land on hillside within the River Ranch parcel

Listed for sale exclusively by:

Traegen Knight

Headquarters West Ltd.
PO BOX 1980
St. Johns, AZ 85936
Phone: (928) 524-3740, Fax: (928) 563-7004, Cell: (602) 228-3494
info@headquarterswest.com
http://www.headquarterswest.com/bighollow

Location:

The ranch is located in south central Apache County, in the eastern portion of Arizona. The ranch is approximately 180 miles east of Phoenix and 180 miles northeast of Tucson just outside of St. Johns, Arizona. US Highway 180 serves as a portion of the boundary of the ranch. The ranch is located in three noncontiguous parcels, the Big Hollow Ranch, the River Ranch, which are located west of St. Johns, and the third parcel, the Summer Ranch, is located in the Apache-Sitgreaves Forest near Alpine, Arizona.

Access:

The Big Hollow Ranch is accessible from paved Highway 61 approximately 5 miles west of St. Johns. The highway serves as a portion of the northern boundary. The River Ranch is accessible from US 180 to county road #6390 (Zion Dam Road), then 3 miles north to the property. The Summer Ranch is accessed by US 180 to Alpine, Arizona. The allotment is located generally west of Alpine on both sides of US 180. Access to the interior of the ranch is provided by numerous public and private dirt roads.

Land Tenure:

1,440 Acres Deeded 3,985 Acres State Lease

320 Acres Bureau of Land Management Lease 13,664 Acres Forest Service Allotment (approximate)

19,409 Acres Total or 30 Sections

Arizona State Lease #05-32826

Bureau of Land Management Lease #6207

Williams Valley Allotment of the Apache/Sitgreaves Forest

Legal Description:

Township 13 North Range 27 East Gila and Salt River Baseline and Meridian

Section 33: SW 1/4

Township 14 North Range 27 East Gila and Salt River Baseline and Meridian

Sections 17 & 29: All

Apache County Assessor parcel numbers: 203-01-006 & 204-12-005

Carrying Capacity:

18 animal units Deeded

49 animal units State lease

136 animal units July 15 to October 15 – Summer Ranch

4 animal units BLM lease

105 animal units total yearlong equivalent

*deeded land capacity based on state rate of 8 head per section

Property Description:

The Big Hollow Ranch contains 160 acres deeded and all the State Lease lands. There is a livestock barn and working corrals located on the deeded land. The River Ranch and Summer Ranch have no building improvements. The remaining 1,280 deeded acres are in the River Ranch and a portion of the Little Colorado River runs through the deeded land.

Vegetation:

Varies from Plains & Desert Grassland to Montane-Conifer Forest. Trees include Pinion/Juniper in the low elevations and Ponderosa Pine, Fir and Aspen in the higher elevations on the Summer Ranch. The deeded lands are mostly covered in Juniper Woodland with some open grassland. Grasses include; blue grama, sacaton, galleta, rice grass, squirrel tail and needle grass. Browse includes fourwing salt brush, white sage and blue sage.

Water: The Big Hollow Ranch has a well with solar pump, one drinker supplied by a

nearby city pipeline and three steel drinkers supplied by Schuster Spring. The River Ranch is supplied by a windmill and the Little Colorado River which runs seasonally. The Summer Ranch water is supplied by numerous springs,

seasonal creeks and dirt tanks.

Utilities: There are no public utilities available on the ranch. There are telephone and

electric lines in the immediate area.

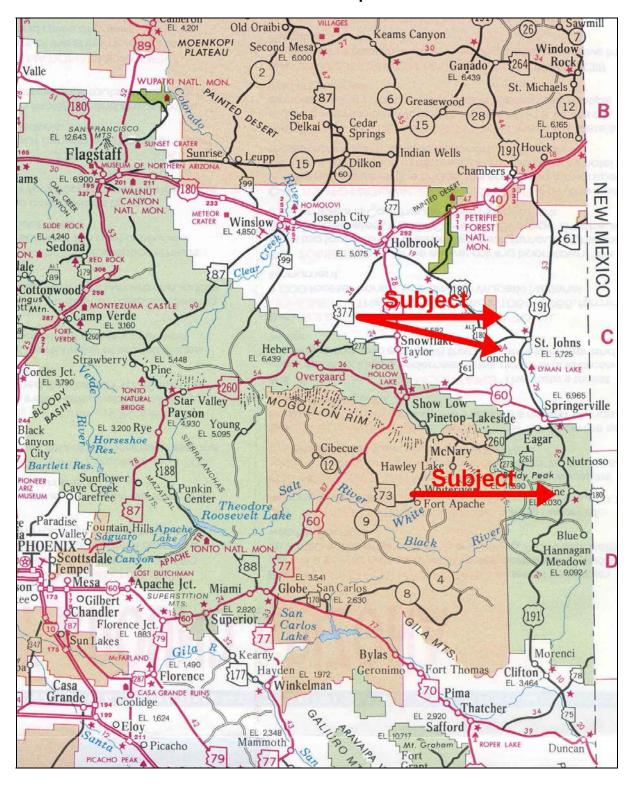
Taxes: 2004 Tax Year \$159.16

2004 State Lease Grazing Fee \$1,399.44

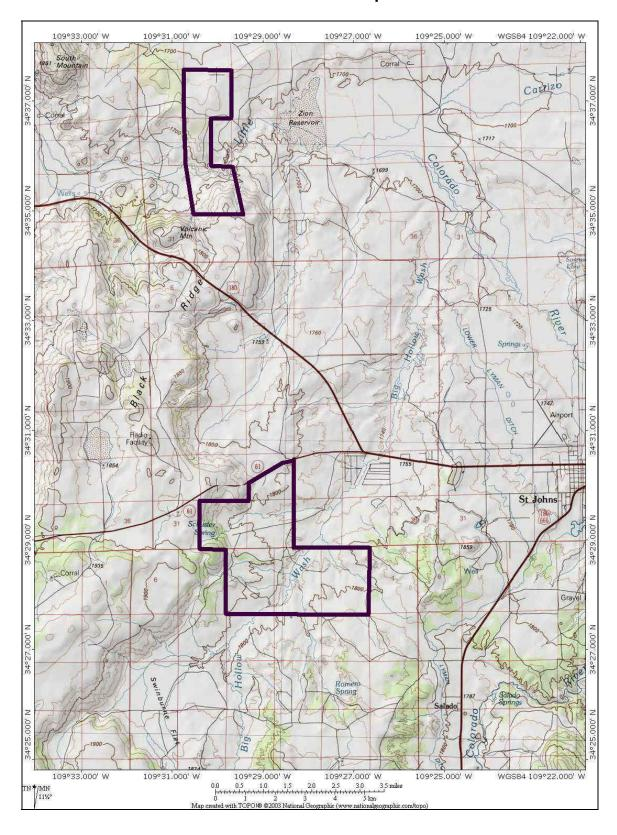
Federal Grazing Fee \$1.43 per animal unit month

Price: \$925,000 – Cash

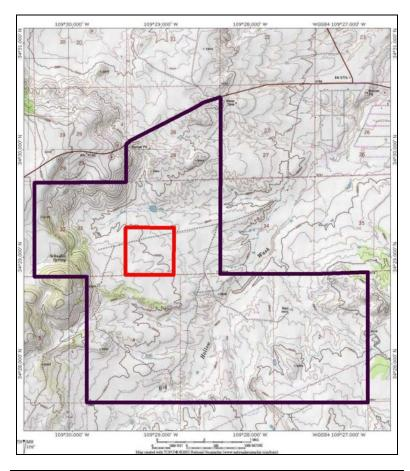
Location Map




St. Johns Area Map



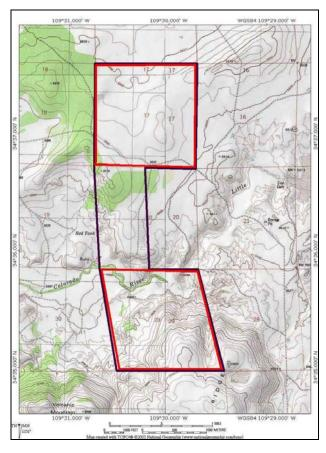
Big Hollow Ranch - Topographic and Aerial Map red outline = deeded land






Disclaimer: This information was obtained from sources deemed to be reliable but is not guaranteed by the Broker. Prospective buyers should check all the facts to their satisfaction. The property is subject to prior sale, price change, or withdrawal.

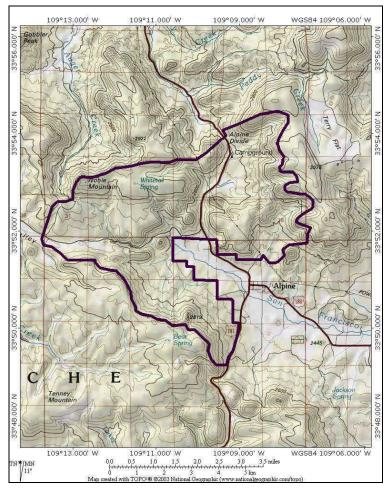
River Ranch Parcel – Topographic and Aerial Map red outline = deeded land





Disclaimer: This information was obtained from sources deemed to be reliable but is not guaranteed by the Broker. Prospective buyers should check all the facts to their satisfaction. The property is subject to prior sale, price change, or withdrawal.

Summer Ranch Parcel – Topographic and Satellite Maps Williams Valey Allotment of the Apache-Sitgreaves Forest





Disclaimer: This information was obtained from sources deemed to be reliable but is not guaranteed by the Broker. Prospective buyers should check all the facts to their satisfaction. The property is subject to prior sale, price change, or withdrawal.



Big Hollow Ranch private land with livestock barn.



Shipping Corrals and Highway on Big Hollow Ranch.



Typical State Lease land on Big Hollow Ranch.



Typical State Lease rangeland on Big Hollow Ranch.



Typical State Lease rangeland on Big Hollow Ranch.



Deeded land on hillside within the River Ranch.



Overlooking the Little Colorado River on the River Ranch.



Overlooking the Little Colorado River on the River Ranch.